Energy Islands

ir. Frank Verschraegen Project Director iLand DEME









Contents

- SARB islands (Oil&Gas, Abu Dhabi)
- iLand(Energy Storage, Belgium)

Satah-Al-Razboot (SARB)

Scope:

2 energy islands, 120 kilometers off the Abu Dhabi (U.A.E.)

coastline

- 1 island: +/- 350m x 450m
- Water depths of +/- 15 meters
- Execution period: contract award
 Feb 2011, completion 2014
- Application: oil drilling (Satah-al-Razboot oil field) + accomodation + harbour

Principle of directional drilling at SARB oil fields

SARB: Some figures ...

Scope of construction works:

- Dredging and reclamation:
 - → +/- 13 million m³
- Harbour with quaywall:
 - 450 m quaywall lenght per island
 - 2,342 pre-cast concrete blocks per island, weight 50 T to 70 T
 - 324,000 m³ concrete

- Shore protection and breakwater, after compaction of the slope:
 - Perimeter length: 1500 m per island, plus 350 m long breakwater
 - 4.5 million tons of rock, various grades
 - 39,000 accropode II units, 7 T



SARB: perspectives

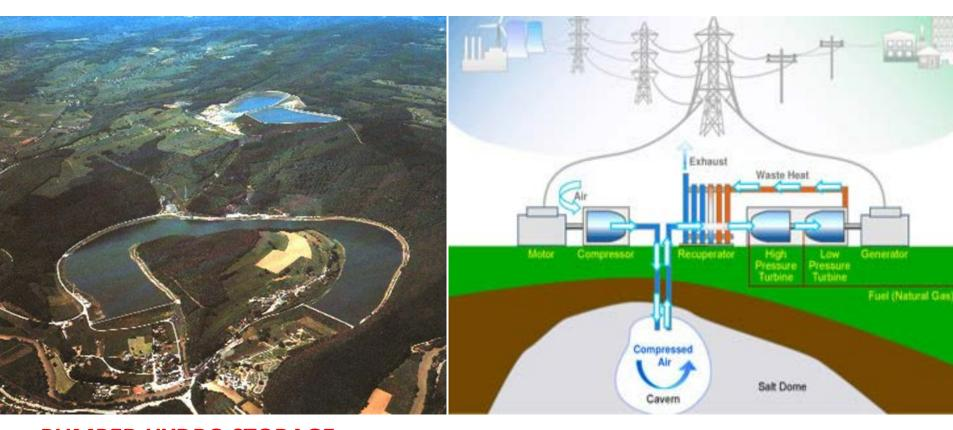
Why such offshore island as opposed to the typical steel well head structures for oil drilling?

- Capacity of the SARB oil fields in UAE: over 100 years.
- It is much cheaper, safer and more sustainable to develop a multipurpose island as drilling platform annex harbour annex accommodation area.
- There is large potential for more artificial island projects offshore in the Gulf, subject to successful commissioning and operation of the first ones.
- Why not similar concepts in the North Sea?

Renewable Energy



LARGE-SCALE ENERGY STORAGE



PUMPED HYDRO STORAGE:

98% of all large-scale energy storage worldwide.

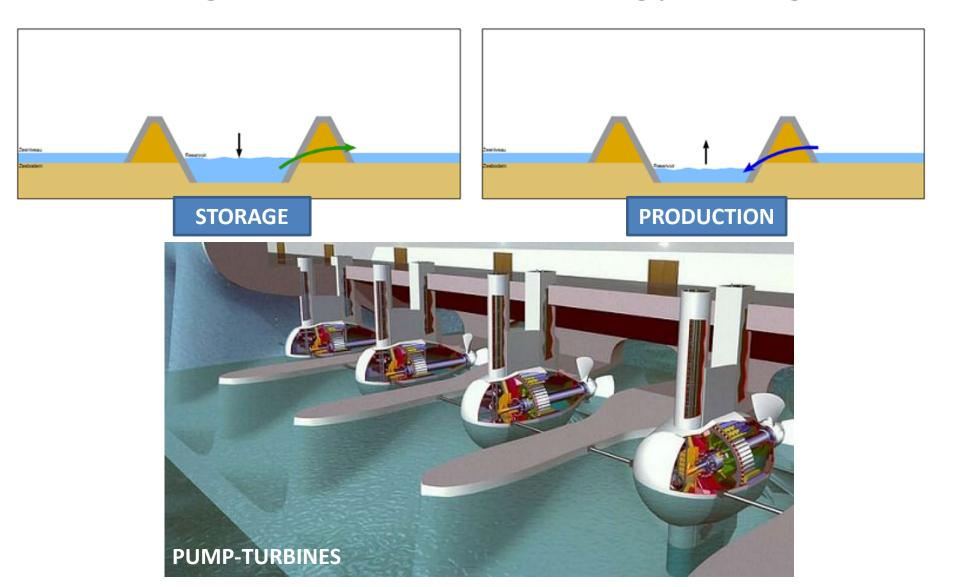
In Belgium: no space available onshore.

COMPRESSED AIR STORAGE:

2 installations built worldwide since 1978.

In Belgium: unfavourable ground conditions.

iLand = Large-scale offshore energy storage



iLand - ENERGY

- Power +/- 500MW (=1/2 nuclear power plant)
- Energy contents +/- 2000MWh
- Grid services
- Arbitrage on power markets





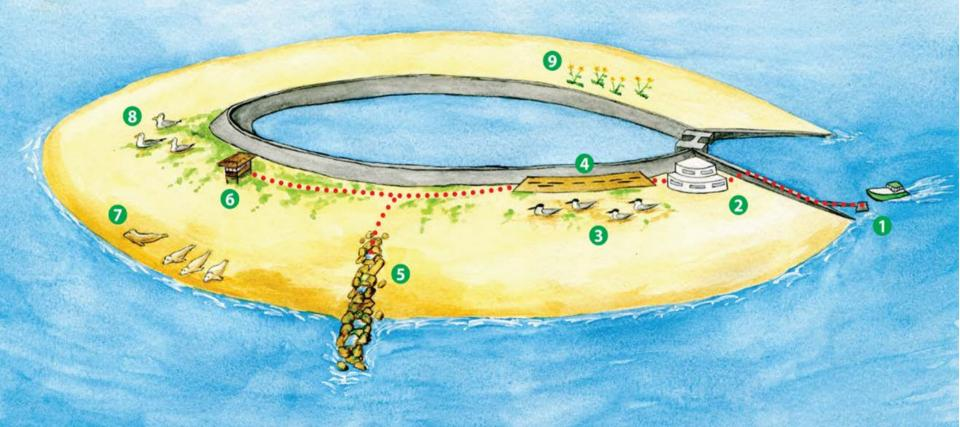
iLand

Artist impression (niet op schaal)

1 pier

- 6 kijkhut
- 2 bezoekerscentrum
- zeehondenrustplaats
- 3 sternenkolonie
- meeuwenkolonie
- 4 uitkijkpunt
- 9 vloedmerkplanten
- **5** strandhoofd
- • • • route geleide wandeling

iLand - NATURE



Thank you!